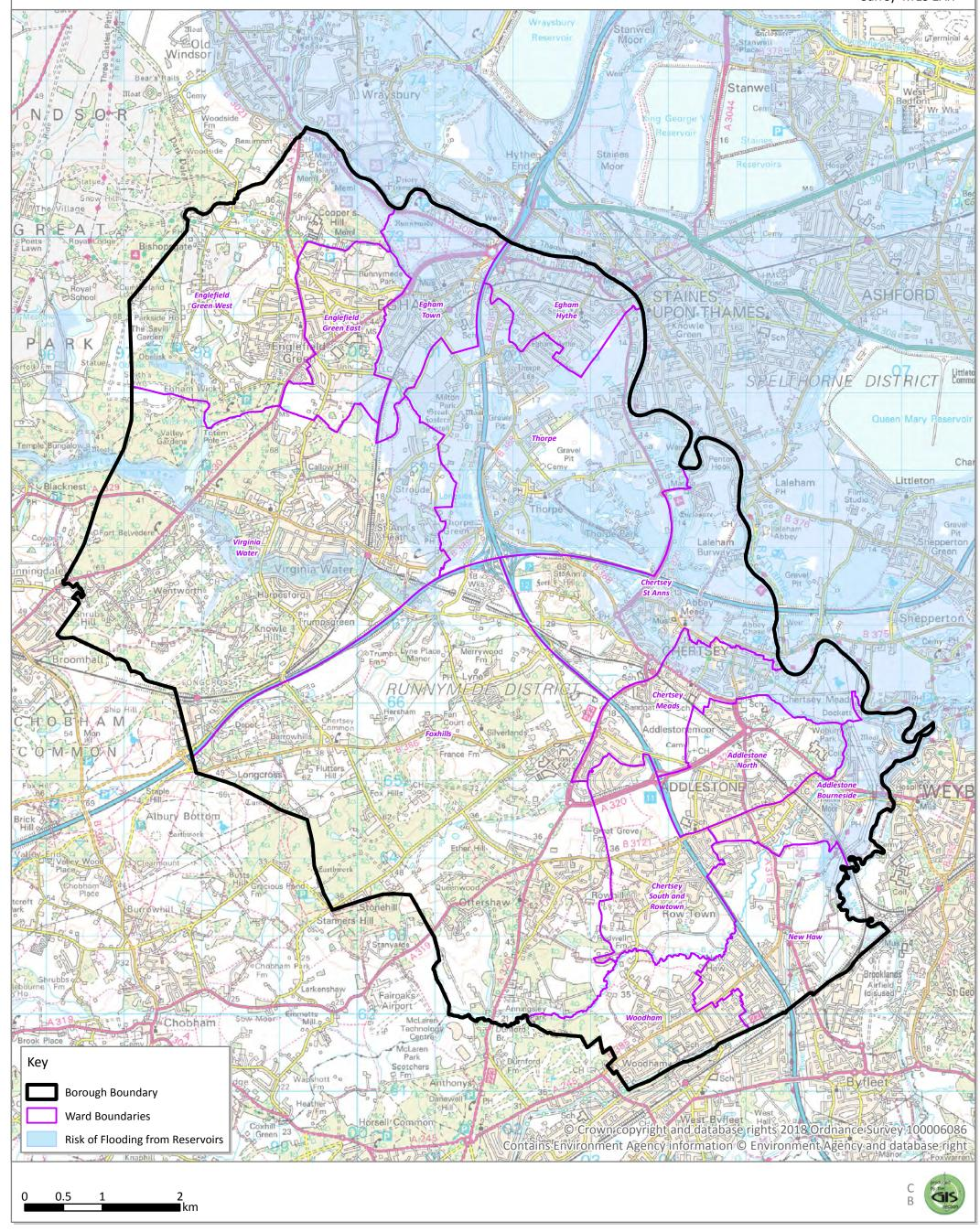


Figure 20a



Risk of Flooding from Reservoirs




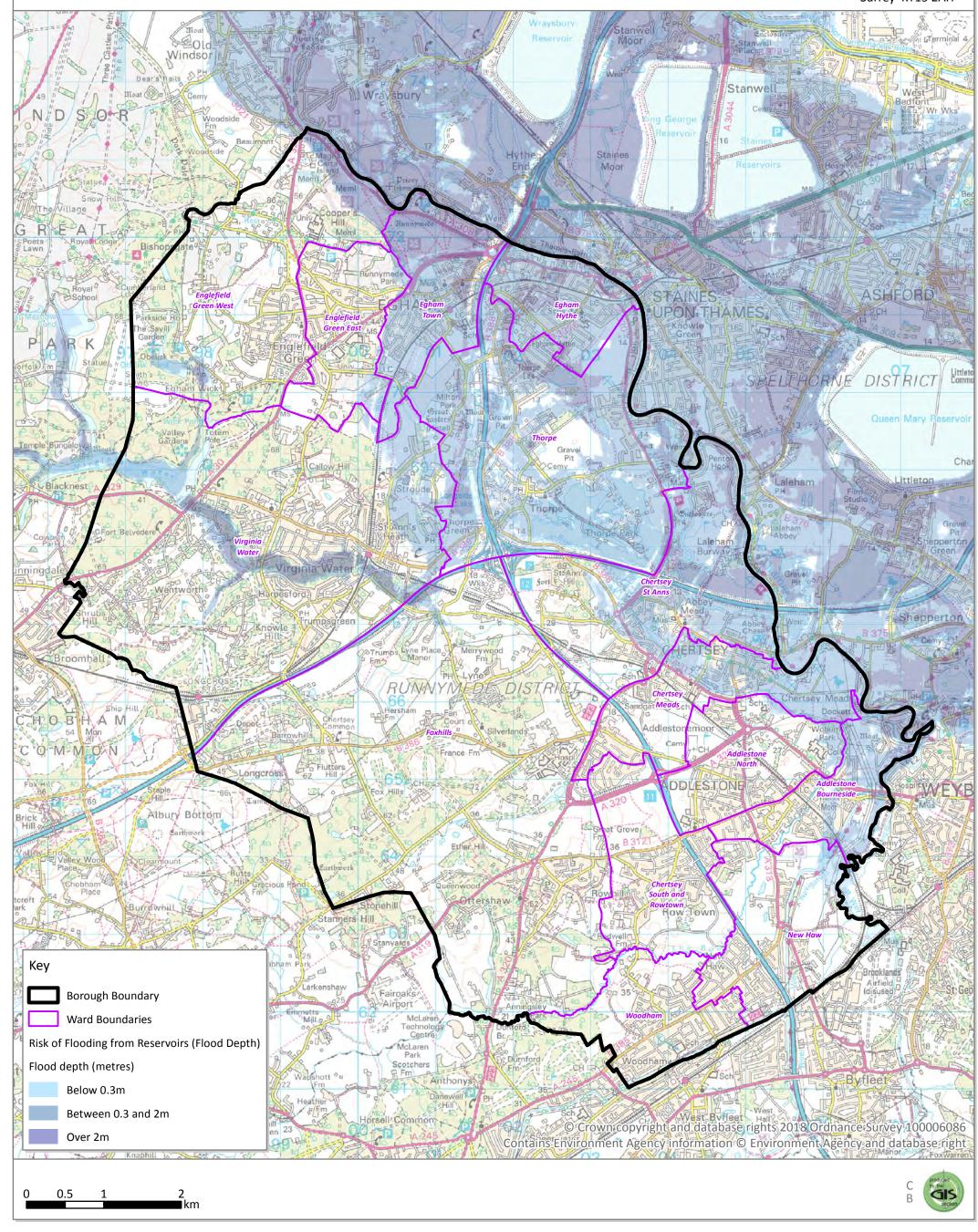


Figure 20b



Risk of Flooding from Reservoirs (Flood Depth)




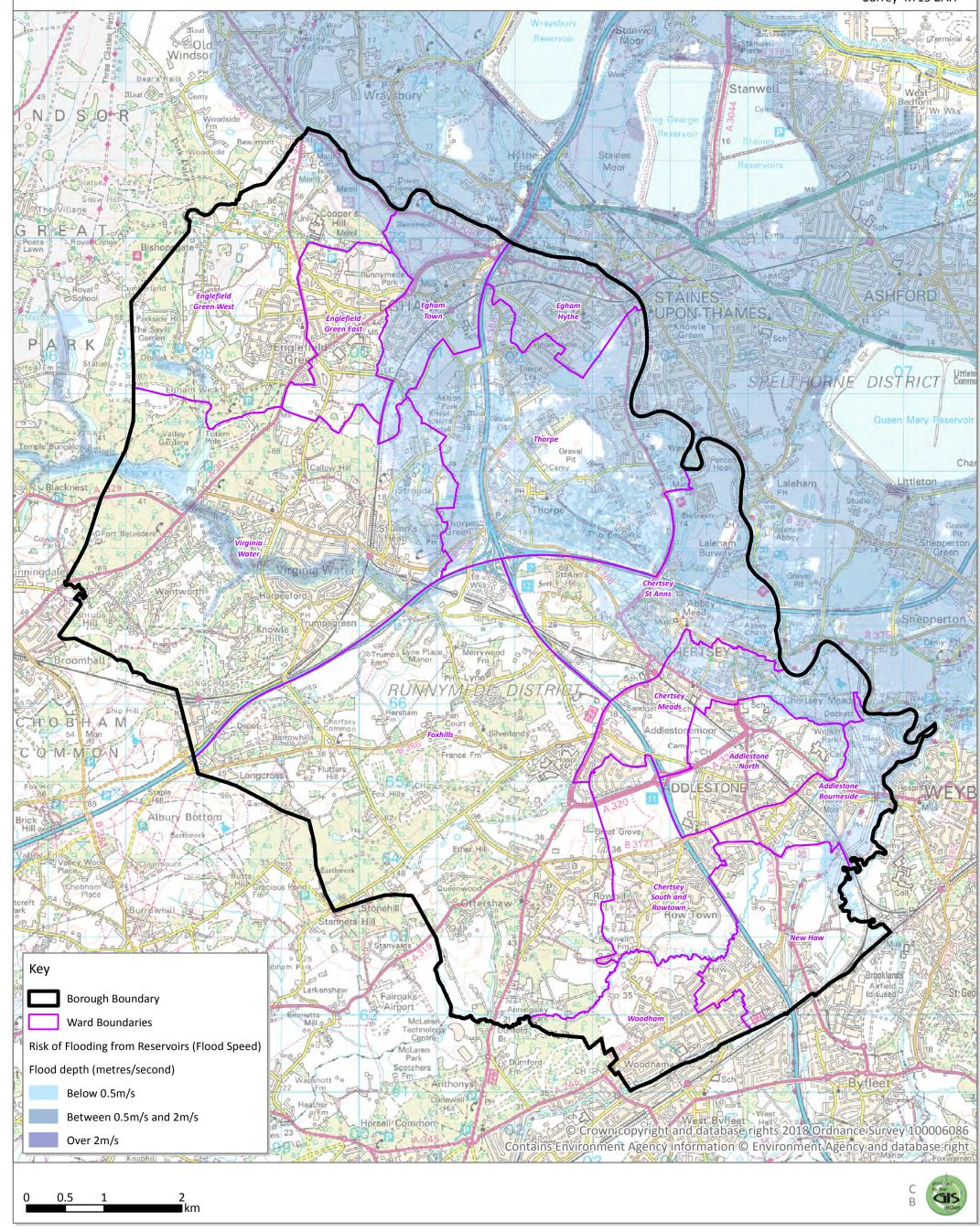


Figure 20c



Risk of Flooding from Reservoirs (Flood Speed)




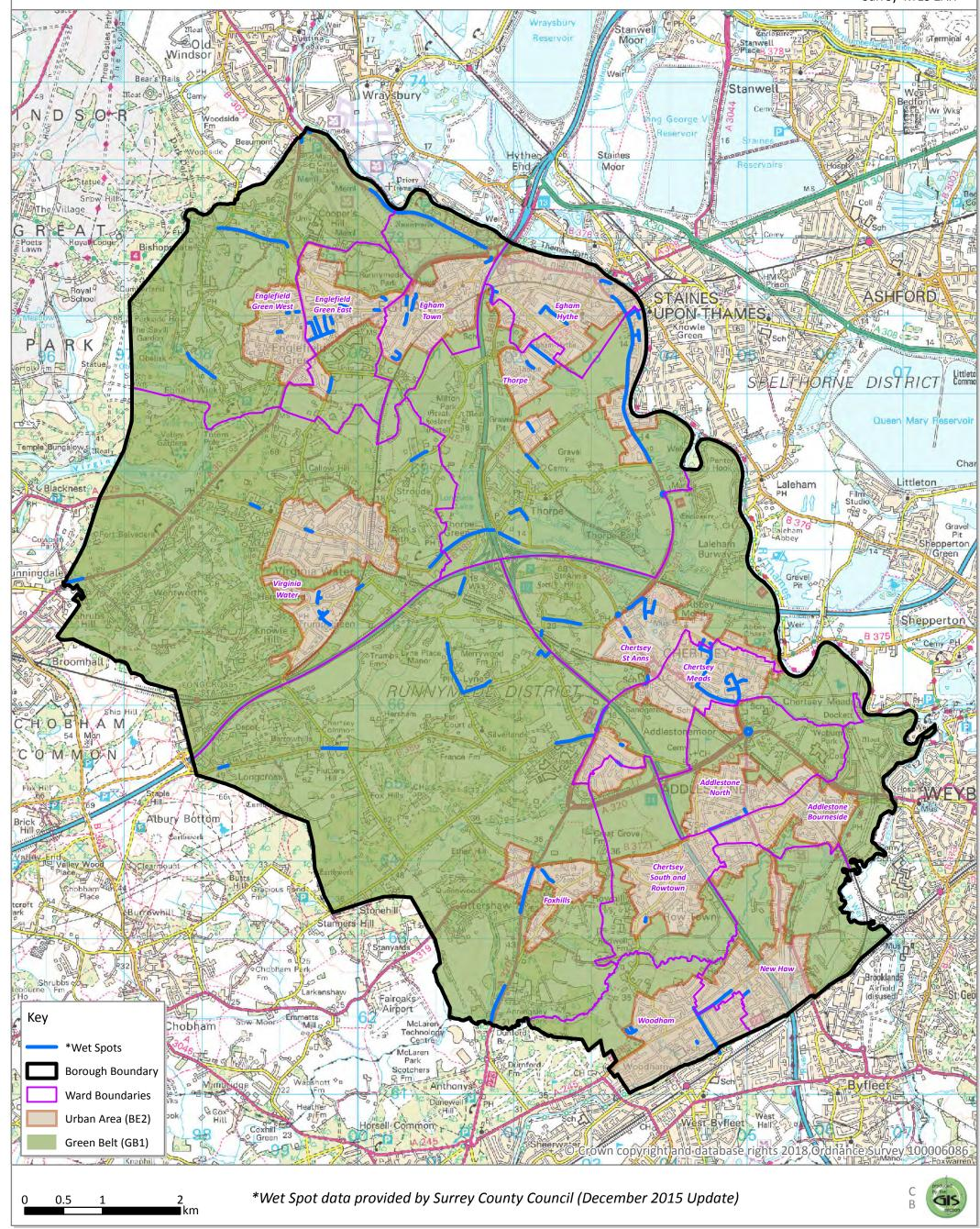


Figure 21

Wet Spots






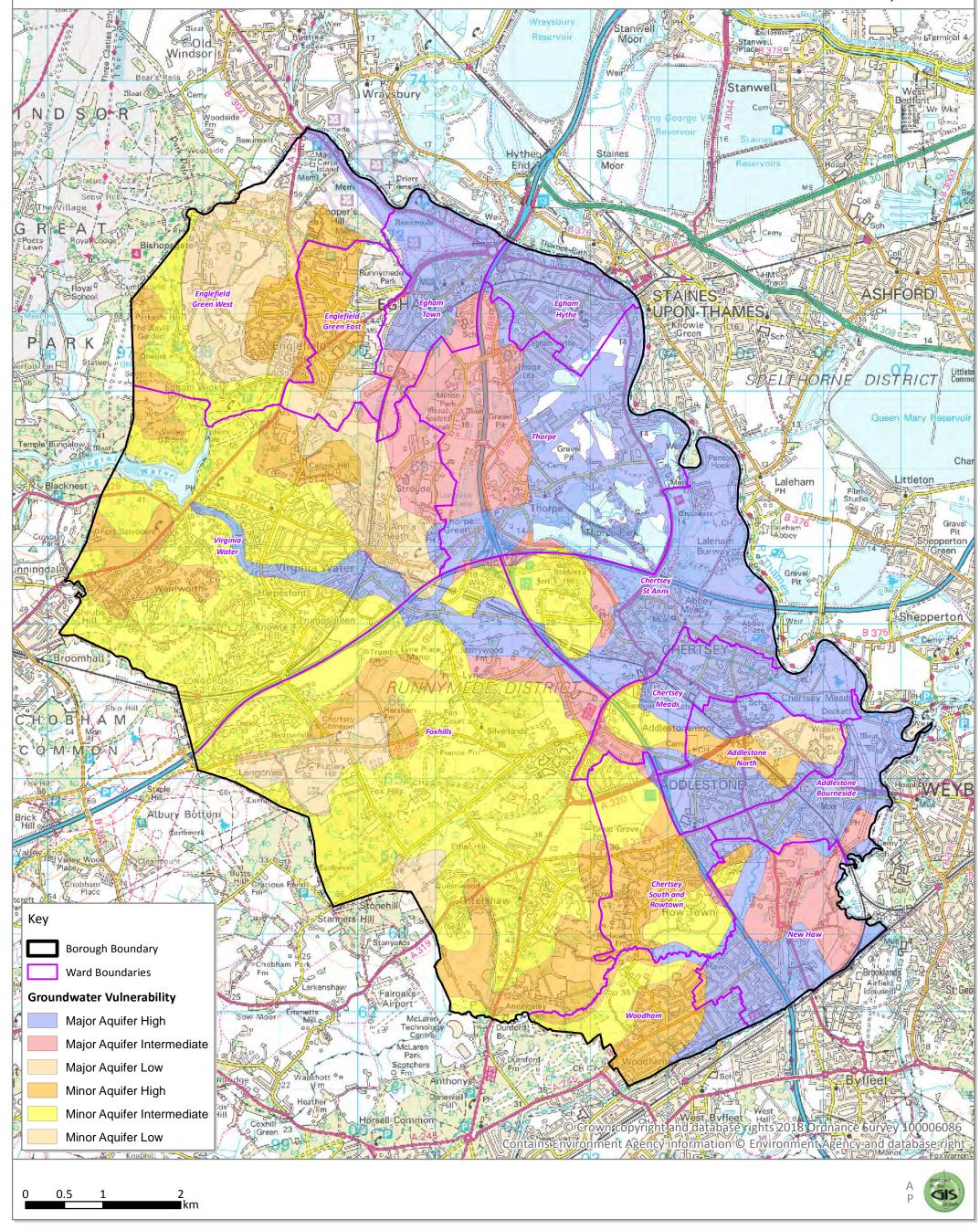


Figure 22



Groundwater Vulnerability






Figure 23



SuDS Drainage Summary

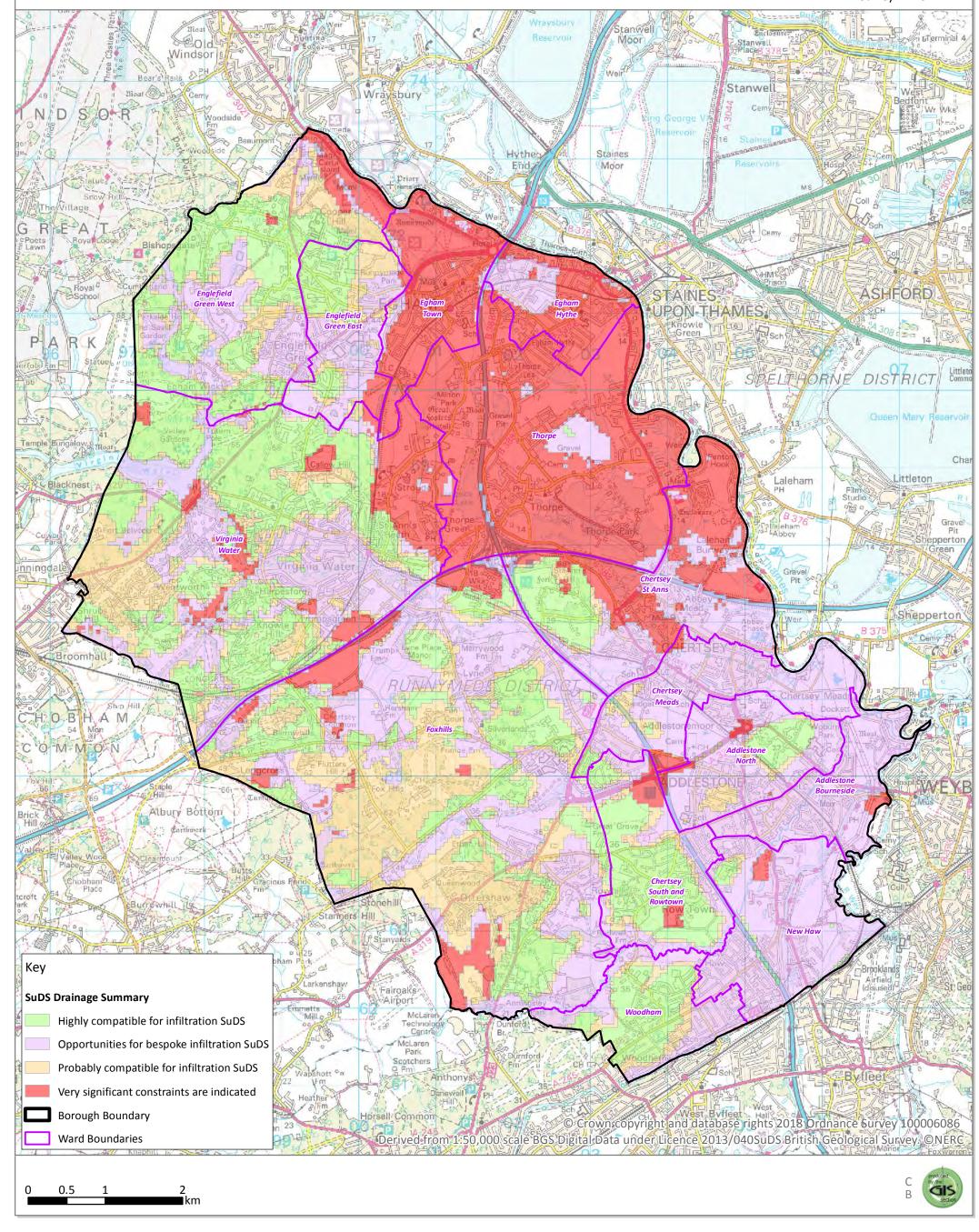


Figure 24

Figure 24 can be found on page 121 of the Strategic Flood Risk Assessment

