Annex Report 4

237561

Issue | 16 December 2014

This report takes into account the particular instructions and requirements of our client.

It is not intended for and should not be relied upon by any third party and no responsibility is undertaken to any third party.

Job number 237561

Ove Arup & Partners Ltd

13 Fitzroy Street London W1T 4BQ United Kingdom www.arup.com



# **Document Verification**

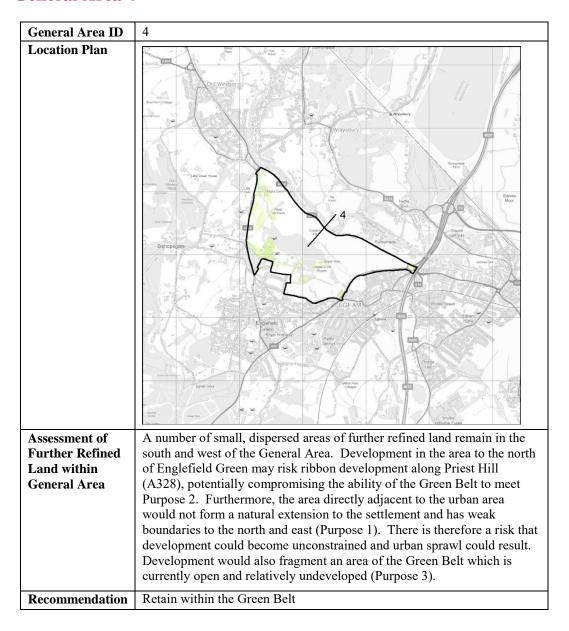


Job title  Document title  Document ref		Green Belt Review  Annex Report 4			Job number 237561 File reference	
						237561
		Revision	Date	Filename	Runnymede Green Belt Review Annex 4 Report ISSUE 161214.docx	
Issue	16 Dec 2014	Description	Final draft			
			Prepared by	Checked by	Approved by	
		Name	Max Laverack	Katya Fox	Christopher Tunnell	
		Signature	Marsh.	Khao	Christopher Tunnely	
		Filename		·	·	
		Description				
			Prepared by	Checked by	Approved by	
		Name				
		Signature				
		Filename				
		Description				
			Prepared by	Checked by	Approved by	
		Name				
		Signature				
		Filename				
		Description				
			Prepared by	Checked by	Approved by	
		Name				
		Signature				
	•	•	Issue Docum	nent Verification wi	th Document 🗸	

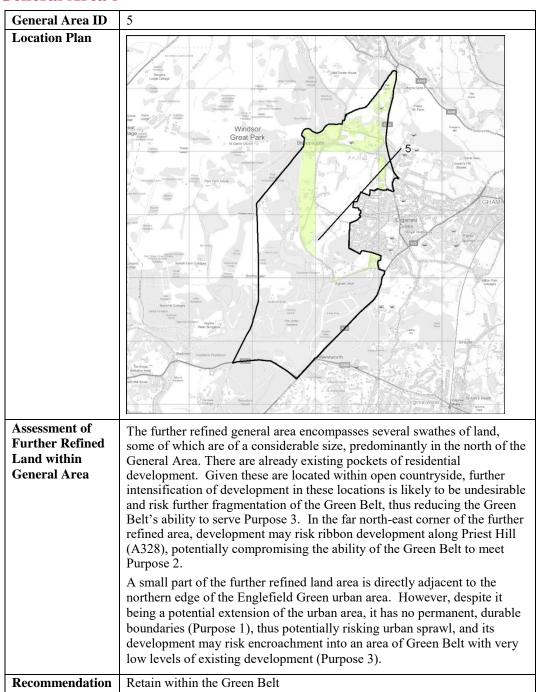
# **Contents**

	Page
General Area 4	1
General Area 5	2
General Area 6	3
General Area 7	4
General Area 8	5
General Area 9	6
General Area 10	7
General Area 11	8
General Area 12	9
General Area 13	10
General Area 15	11
General Area 16	12
General Area 19	13
General Area 20	14
General Area 21	15
General Area 22	16
General Area 25	17
General Area 26	18
General Area 27	19
General Area 28	20
General Area 29	21
General Area 33	22
General Area 34	23
General Area 35	24
General Area 36	25
General Area 39	26
General Area 40	27
General Area 41	28
General Area A	29
General Area B	30
General Area D	31
General Area E	32
General Area F	33

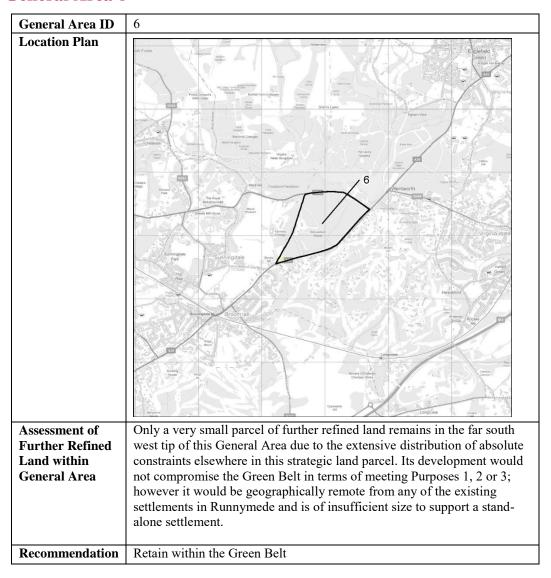
## **General Area 4**



## **General Area 5**

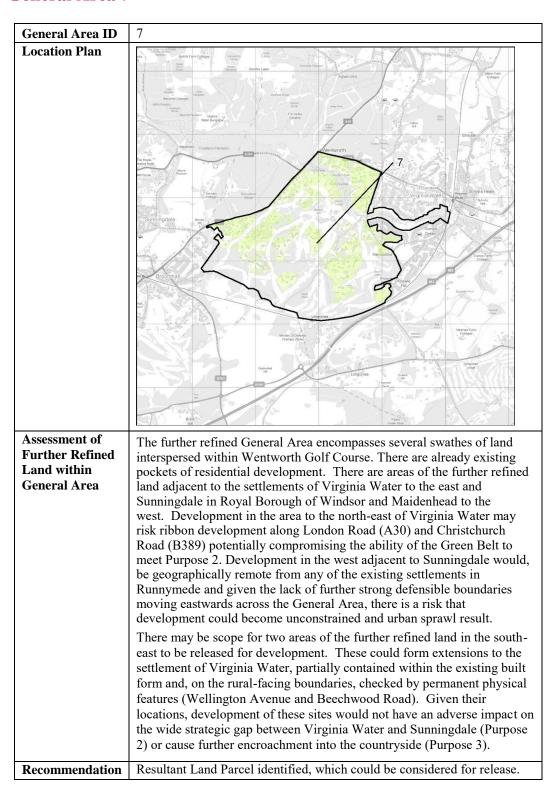


## General Area 6



Green Belt Review Runnymede Borough Council

## General Area 7

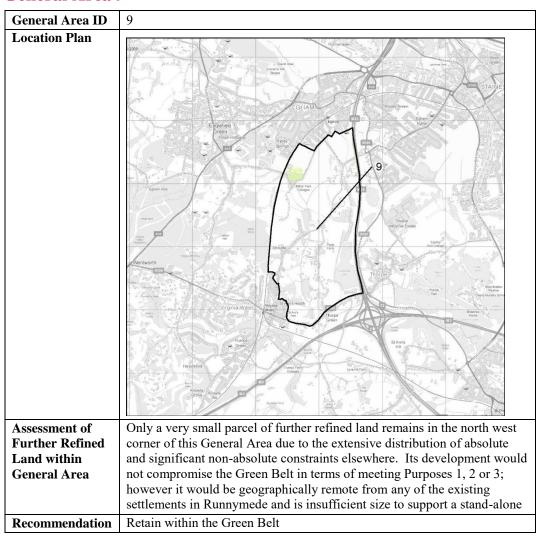


Page 4 237561 | Issue | 16 December 2014

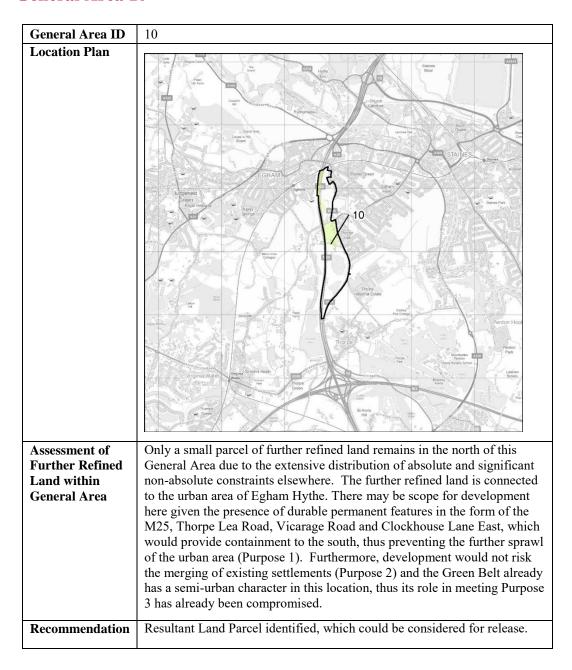
#### General Area 8

## General Area ID **Location Plan** Assessment of A significant area of further refined land remains in the west of the General **Further Refined** Area. This swathe of countryside retains an open character and Land within development would encroach on this, compromising the ability of the Green General Area Belt to meet Purpose 3. Given the lack of durable boundary features, unchecked development would also risk damage to the gap between Egham and Virginia Water (Purpose 2). In the extreme south of the further refined land parcel, there may be scope for limited release of Green Belt for development. This area is adjacent to the settlement of Virginia Water and could form a natural extension to the urban area, partially contained within existing built form and bounded by permanent physical features (Hollow Lane and Callow Hill) to prevent further encroachment into the countryside (Purpose 3). As part of a wider and less essential gap between settlements, a well-defined area of release would not compromise the ability of the Green Belt to meet Purpose 2. Part of the further refined land overlaps with a designated Major Developed Site (Royal Holloway University of London, Egham Hill). There may be potential for intensification of the site within its existing durable boundaries (Purpose 1). The special development policies that apply to Major Developed Sites in the Green Belt (Local Plan Saved Policies) set out a clear position on acceptable levels of redevelopment and infilling on such sites; and assuming that these policies are retained in the emerging Local Plan, there is no particular case for the exclusion of this land from the Green Belt. Particularly, given the long term interest of the Royal Holloway University of London in the site, which means that is unlikely that it would come forward for alternative development. Recommendation Resultant Land Parcel identified, which could be considered for release.

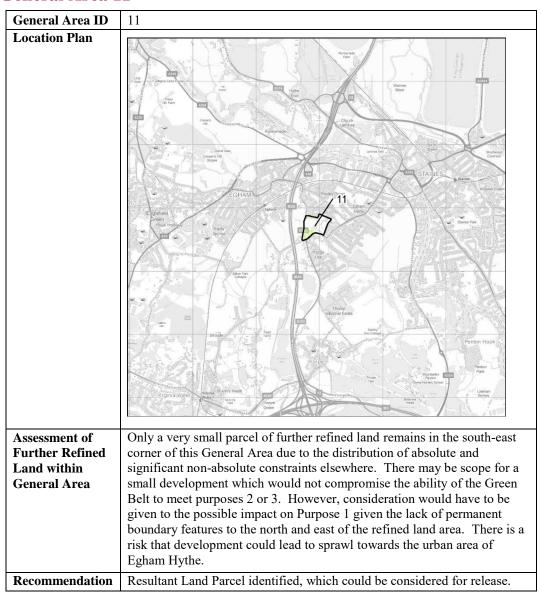
## General Area 9



## **General Area 10**



## **General Area 11**



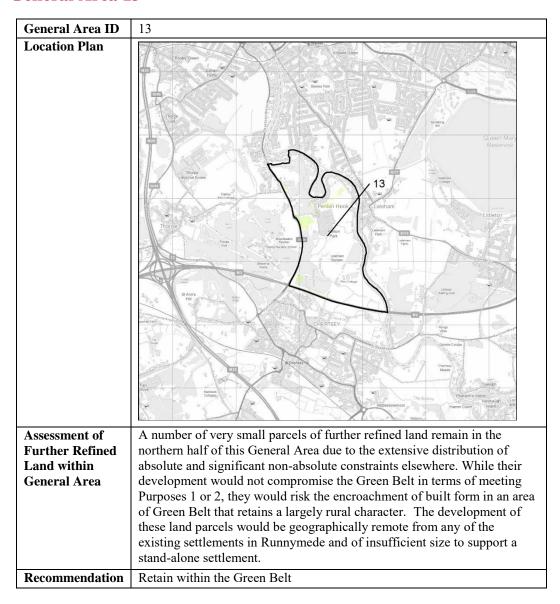
Green Belt Review Runnymede Borough Council

## **General Area 12**

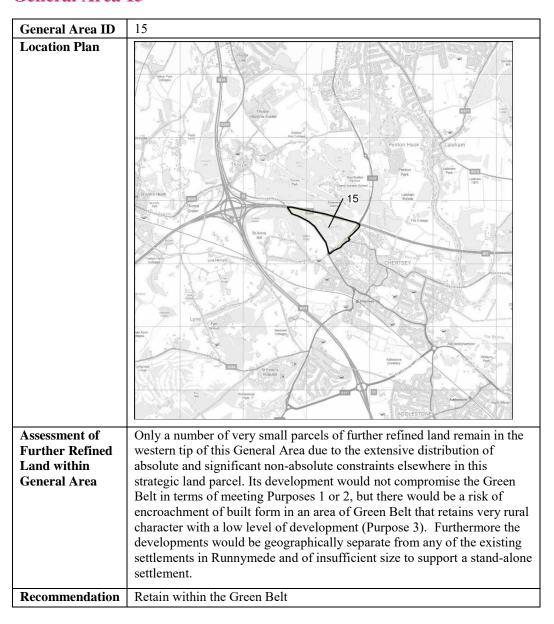
# **General Area ID** 12 **Location Plan** Assessment of A number of small, dispersed areas of further refined land remain in the **Further Refined** General Area. While their development would not compromise the ability Land within of the Green Belt to meet Purposes 1 and 2, aside from a small area within General Area the village of Thorpe and another contiguous to the Thorpe Industrial Estate, they are all geographically remote from existing settlements and insufficient in size to support stand-alone settlements. There is also a risk that the development of these areas would compromise the nonfragmented swathe of Green Belt between Chertsey and Egham Hythe (Purpose 3). Given the special development policies that apply to Thorpe within the Local Plan Saved Policies and assuming these are retained in the emerging Local Plan, there is no case for removing the small fragment of further refined land within the village from the Green Belt, whilst the small area contiguous to the Thorpe Industrial Estate already contains dwelling houses and is unlikely to have significant further development potential. Retain within the Green Belt Recommendation

Page 9 237561 | Issue | 16 December 2014 J:237000/237561 - GREEN BELT REVIEW:4 INTERNAL PROJECT DATA'4-05 ARUP REPORTSIFINAL FINAL REPORTIRUNYMEDE GREEN BELT REVIEW ANNEX 4 REPORT ISSUE 161214 DOCX

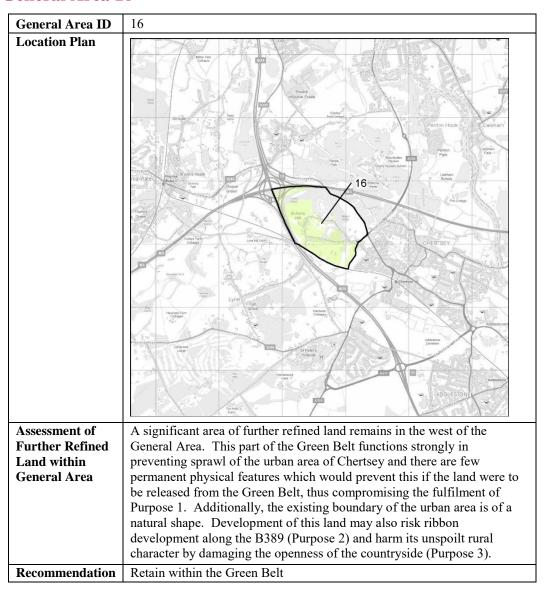
## **General Area 13**



## **General Area 15**



## **General Area 16**



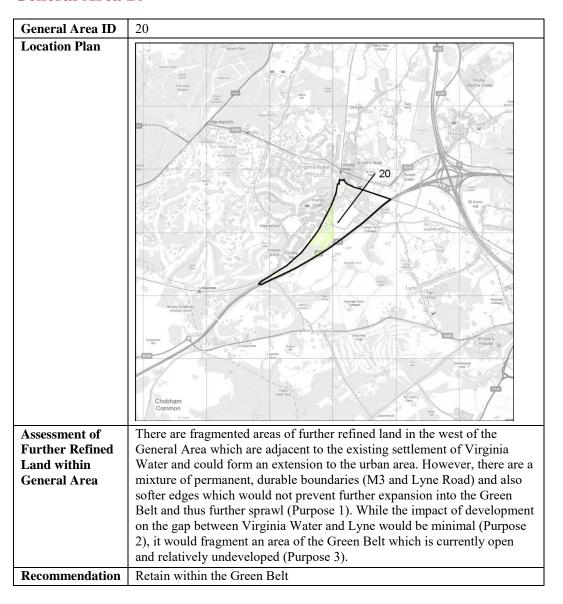
Green Belt Review Annex Report 4 Runnymede Borough Council

## **General Area 19**

General Area ID	19				
	Free Street				
Assessment of Further Refined Land within General Area	Three areas of further refined land remain in the eastern part of the General Area. There may be scope for a development area to be defined using permanent physical features (M3, M25, Green Road and Lyne Lane) to protect surrounding Green Belt from urban sprawl (Purpose 1). Consideration would have to be given to the potential eroding of the gap between Virginia Water and Thorpe (Purpose 2). However, given existing ribbon development along the B389, this separation has already been compromised and it is unlikely that further development within the defined area would worsen this position. Additionally, existing developments along Green Lane and Sandhills Lane are such that it				
	already has a semi-urban character rather than open countryside, thus its role in meeting Purpose 3 has already been compromised. However,				
	despite this, caution should be shown towards the release of land for				
	development that further fragments the significant swathe of Green Belt land stretching from Egham to Lyne.				
Recommendation	Resultant Land Parcel identified, which could be considered for release.				

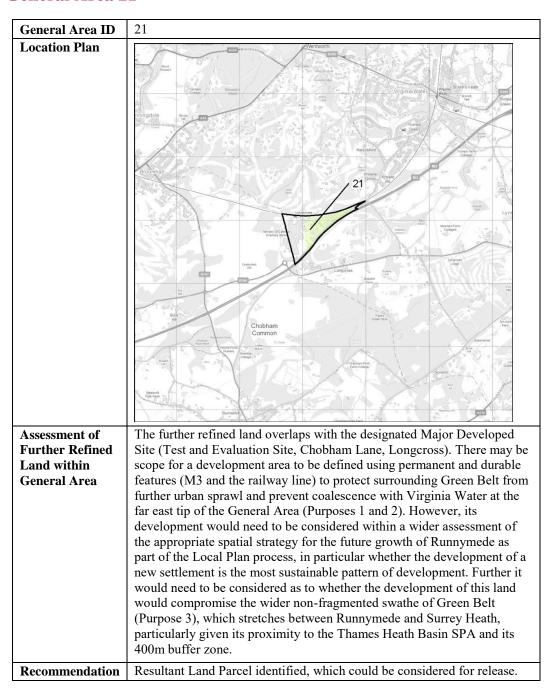
237561 | Issue | 16 December 2014 Page 13 1/227000/237561 - GREEN BELT REVIEW/4 INTERNAL PROJECT DATA/4-05 ARUP REPORTS/FINAL FINAL REPORT/RUNYMEDE GREEN BELT REVIEW ANNEX 4 REPORT ISSUE 1612/14.DDCX

## **General Area 20**



Green Belt Review Runnymede Borough Council

## **General Area 21**



Page 15 237561 | Issue | 16 December 2014

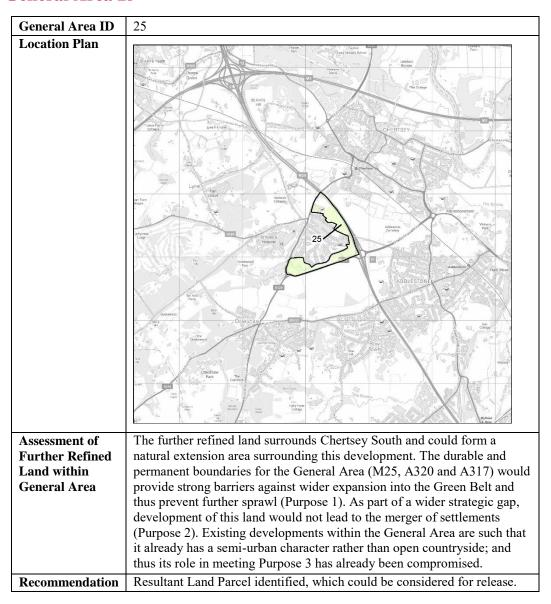
Green Belt Review Annex Report 4 Runnymede Borough Council

## **General Area 22**

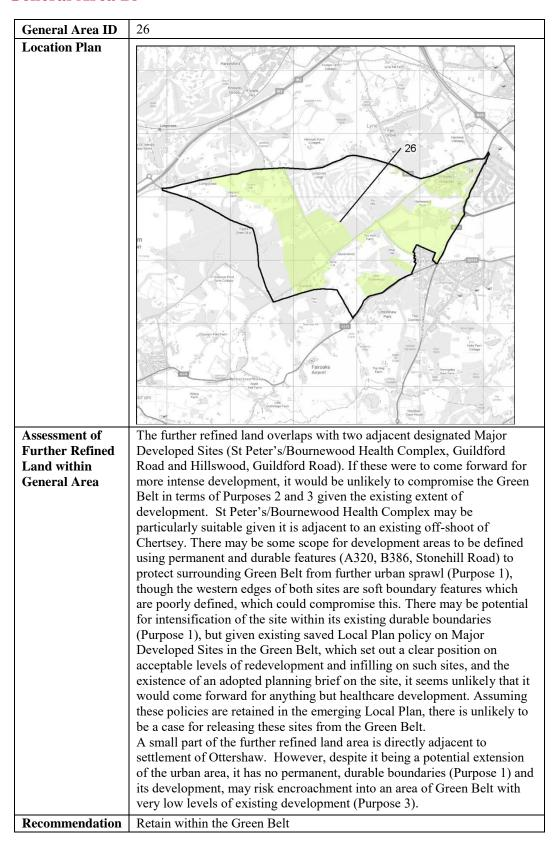
Location Plan			
	TOTAL STATE OF THE		
Assessment of Further Refined Land within General Area	The further refined land predominantly overlaps with the designated Major Developed Site (Test and Evaluation Site, Chobham Lane, Longcross). There may be scope for a development area to be defined using permanent and durable features (M3, B386 and Kitsmead Lane) to protect surrounding Green Belt from further urban sprawl. However, this would need to be considered within a wider assessment of the appropriate spatial strategy for the future growth of Runnymede as part of the Local Plan process, in particular whether a new settlement/ substantial expansion of the existing village of Longcross is the most sustainable pattern of development. Further it would need to be considered as to whether the development of this land would compromise the wider non-fragmented swathe of Green Belt (Purpose 3), which stretches between Runnymede and Surrey Heath, particularly given its proximity to the Thames Heath Basin SPA and its 400m buffer zone.  Although the development of the further refined land to the east of Kitsmead Lane would not compromise the Green Belt in terms of meeting Purposes 1 and 2; it is judged that it would challenge Purpose 3 since it would fragment an existing swathe of Green Belt and further there are no existing permanent durable boundaries that would contain sprawl.  Resultant Land Parcel identified, which could be considered for release.		

237561 | Issue | 16 December 2014 Page 16 1/227000/237561 - GREEN BELT REVIEW/4 INTERNAL PROJECT DATA/4-05 ARUP REPORTS/FINAL FINAL REPORT/RUNYMEDE GREEN BELT REVIEW ANNEX 4 REPORT ISSUE 1612/14.DDCX

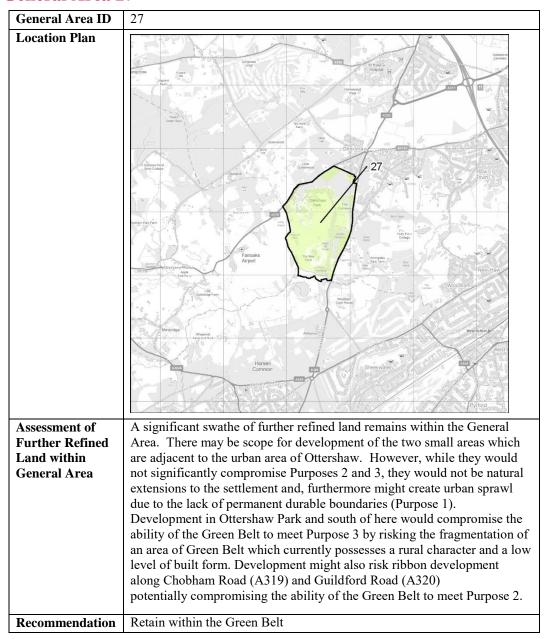
## **General Area 25**



## General Area 26



## **General Area 27**



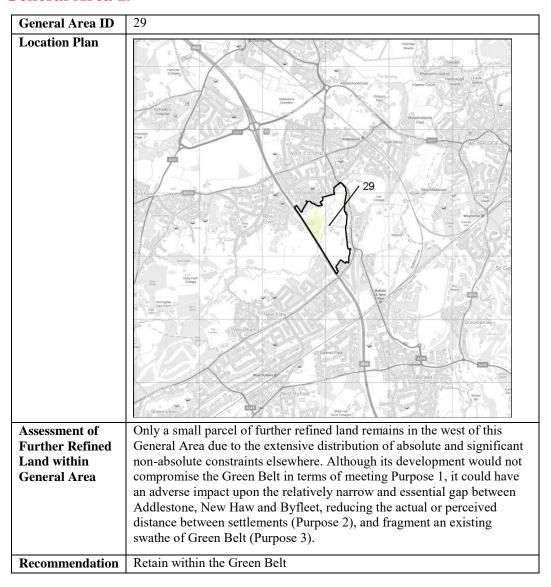
Green Belt Review Annex Report 4 Runnymede Borough Council

## **General Area 28**

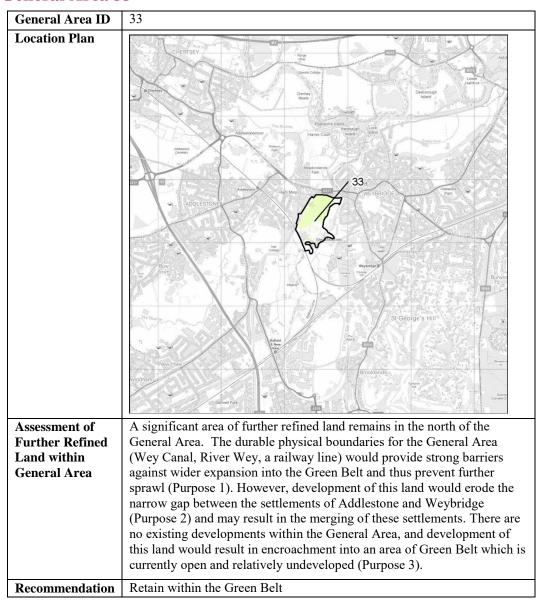
General Area ID	28
Assessment of Further Refined Land within General Area	The further refined land parcel encompasses several swathes of land dispersed throughout the General Area. In general, though the development of this land would not compromise the Green Belt in terms of meeting Purpose 1. However, it would risk the merging of settlements, particularly in the east where the gap between Addlestone and New Haw/Woodham is very narrow, thus compromising the ability of the Green Belt to meet Purpose 2.  There are several exceptions to this where the release of land for development might be possible. There are four small areas of the further refined land parcel which are adjacent to existing settlements (Ottershaw and Addlestone) which could form natural extensions. They are partially contained within the existing built form and, on the rural-facing boundaries, generally bounded by permanent physical features or would create a natural settlement boundary (Purpose 1). Given the locations of the proposed areas for release, and their scale, development of these sites would not have an adverse impact on the gaps between Ottershaw, Addlestone and New Haw/Woking (Purpose 2) or cause further encroachment into the countryside (Purpose 3).
	Resultant Land Parcel identified, which could be considered for release.

237561 | Issue | 16 December 2014 Page 20 1/227000/237561 - GREEN BELT REVIEW/4 INTERNAL PROJECT DATA/4-05 ARUP REPORTS/FINAL FINAL REPORT/RUNYMEDE GREEN BELT REVIEW ANNEX 4 REPORT ISSUE 1612/14.DDCX


## **General Area 29**



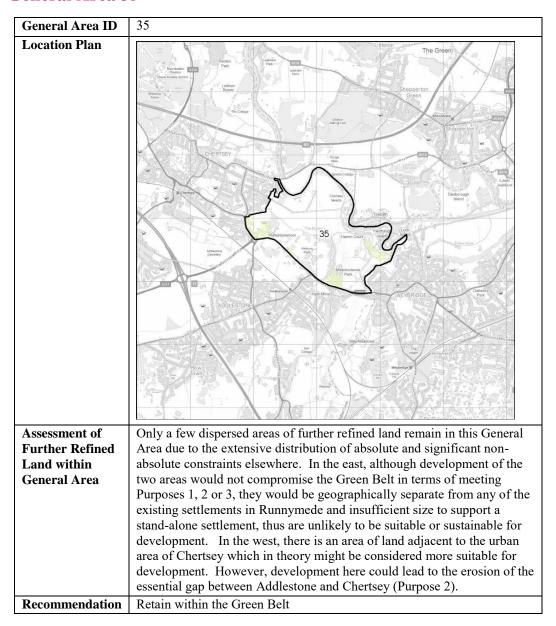
## General Area 33



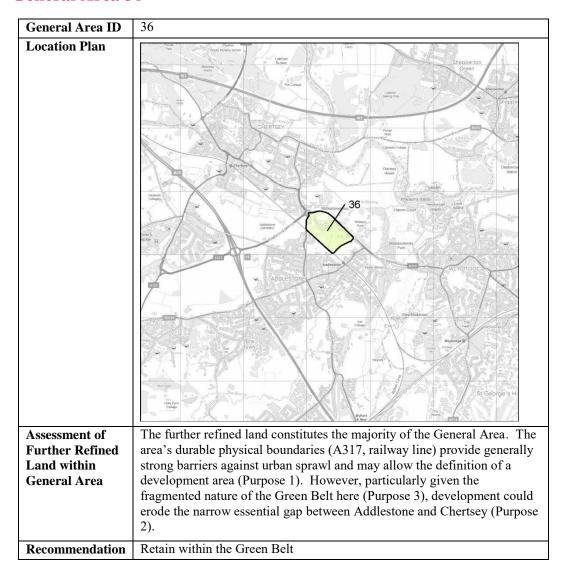
## **General Area 34**



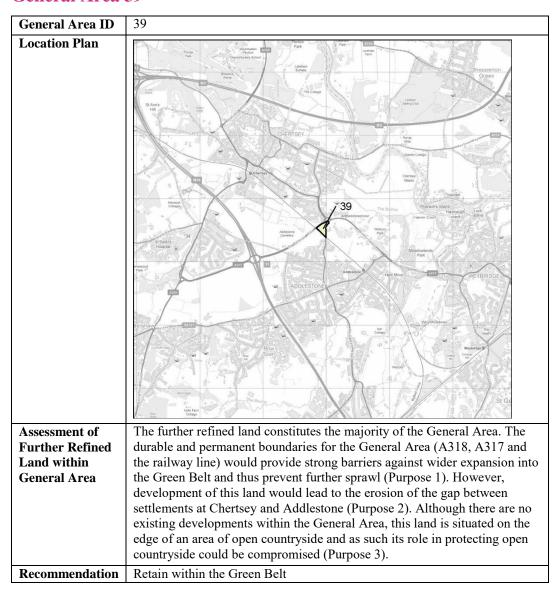
## **General Area 35**



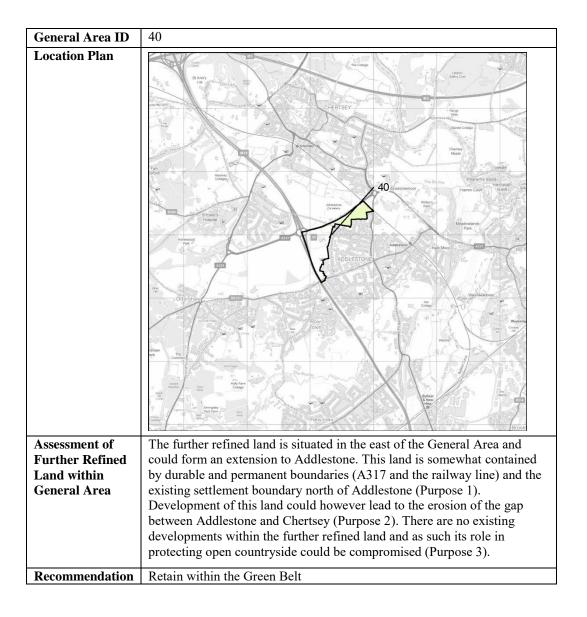
## **General Area 36**



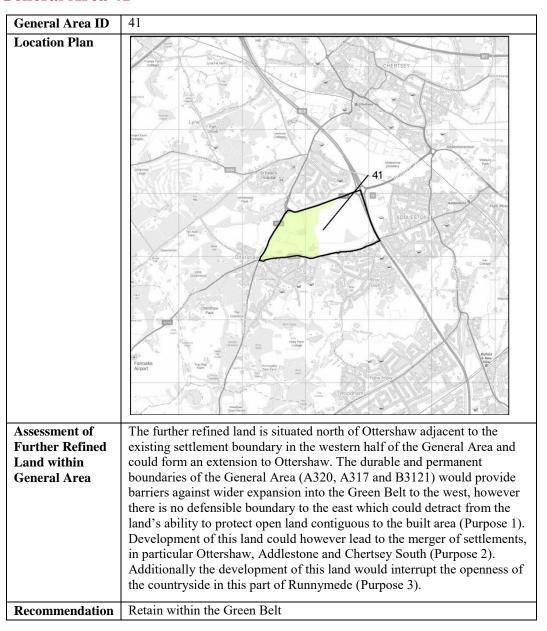
## **General Area 39**



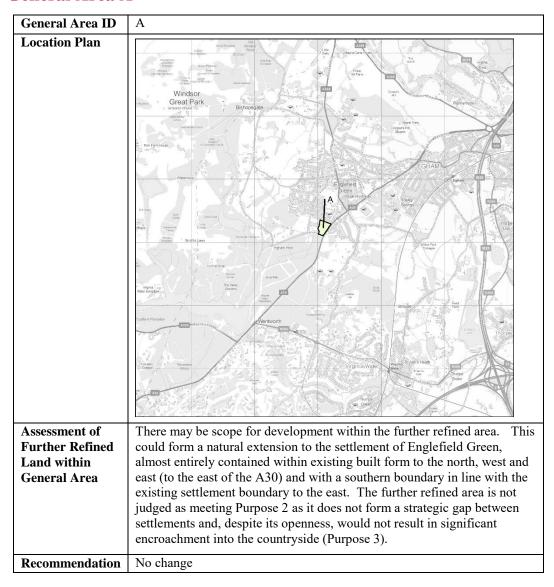
## **General Area 40**



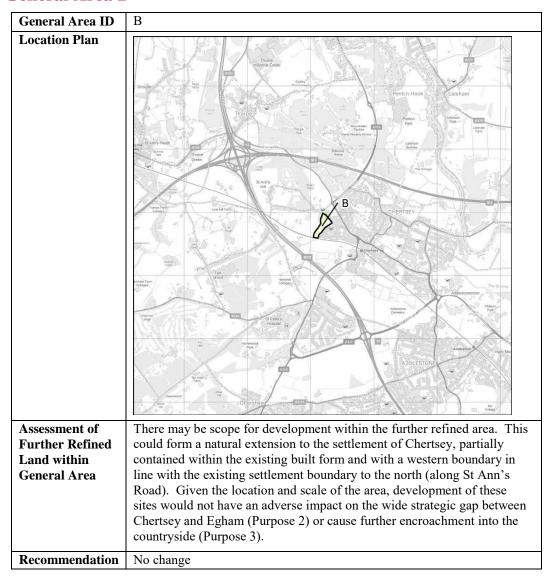
## **General Area 41**



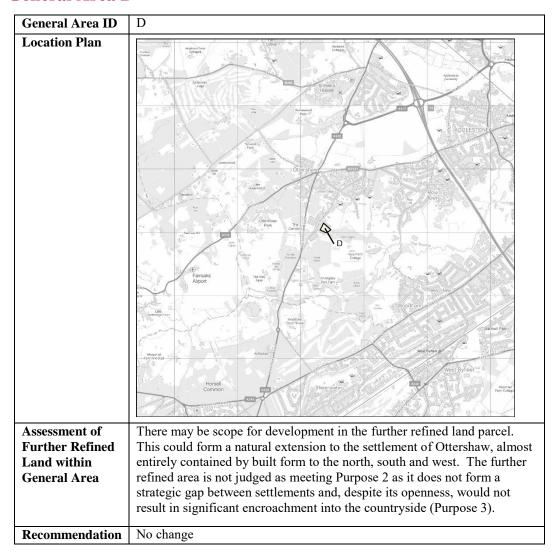
## General Area A



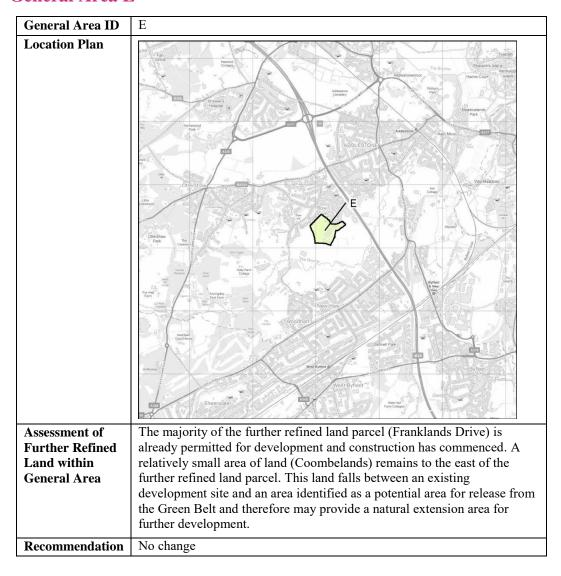
## General Area B



## General Area D



## General Area E



## General Area F

